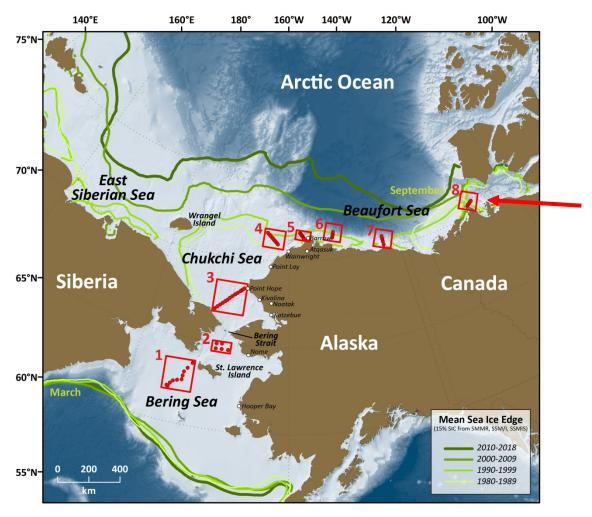
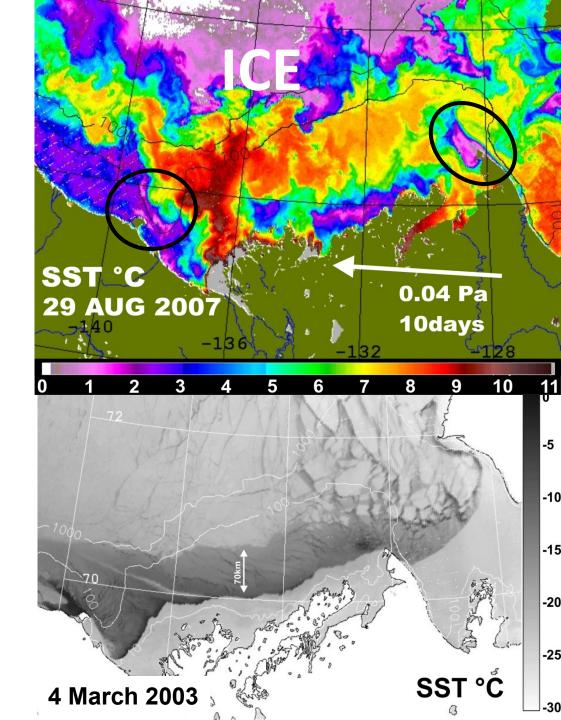
DBO8: Cape Bathurst, Canada

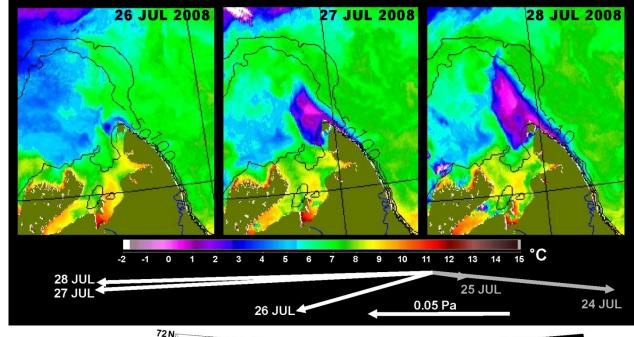


DBO8:

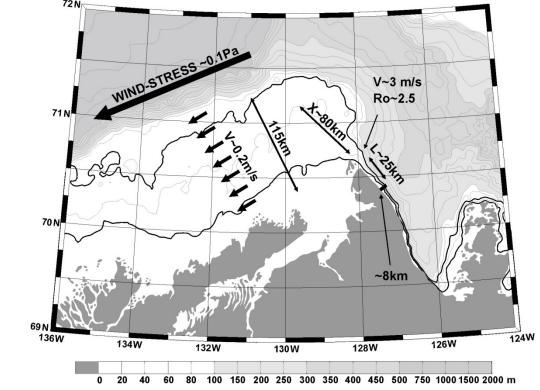
- Benthic hotspot
- Bowhead Whale feeding
- Upwelling/Downwelling

Summer and Winter upwelling over the Canadian Beaufort Shelf





Cape Bathurst Upwelling is topographically enhanced by isobath convergence from the shelf to the cape.

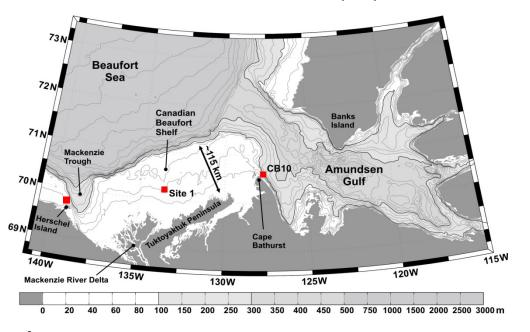


Upwelling hotspot moorings:

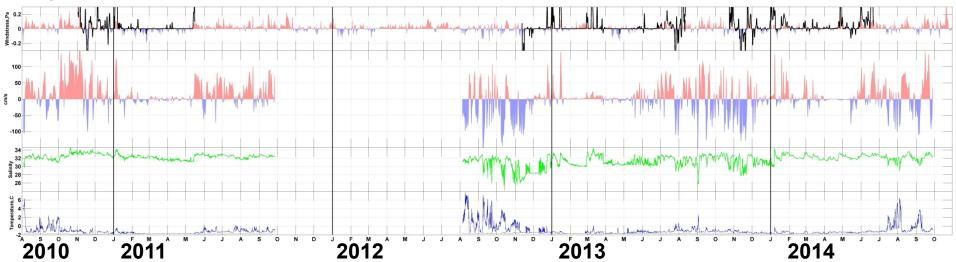
Cape Bathurst, 38m: 2010-2019 time series

ADCP

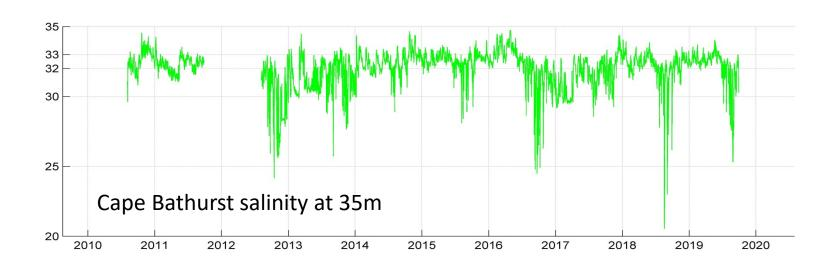
Hershel Island, 40m: 2014-2019. Both sites redeployed in 2019.

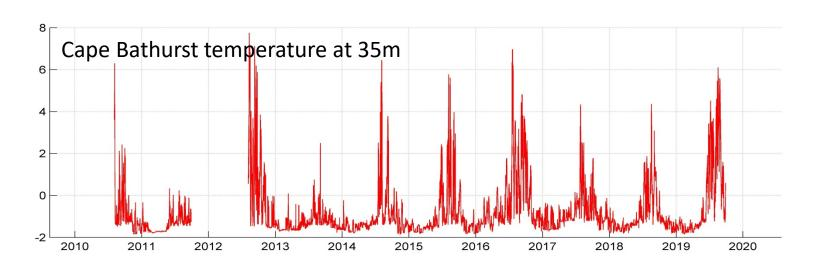


Cape Bathurst 2010-2014

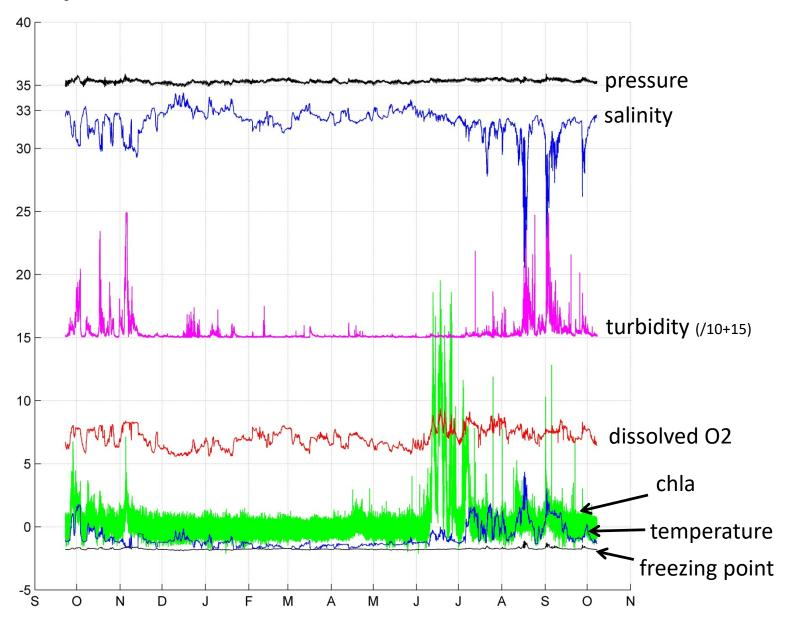


2014-2019 time series at Cape Bathurst:





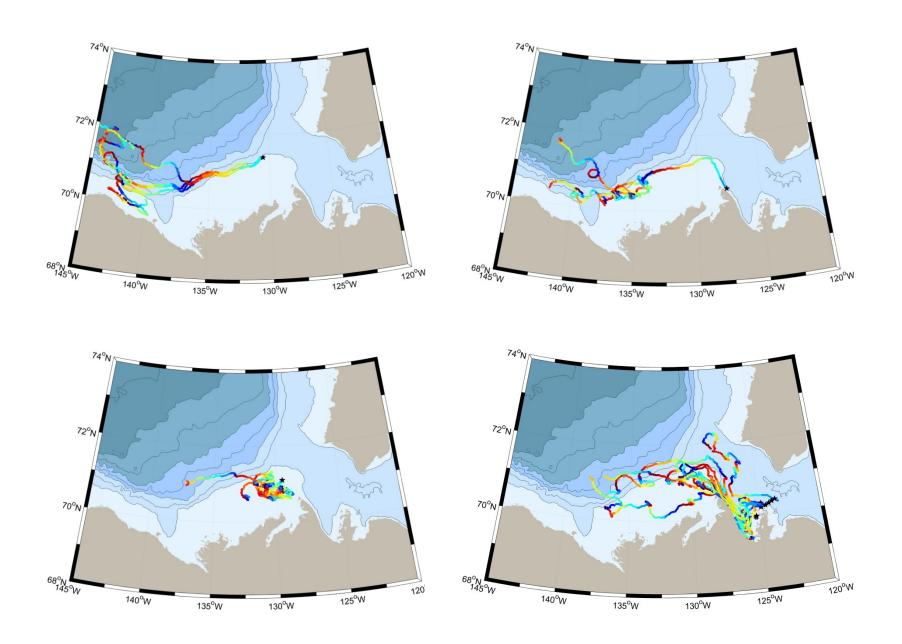
2017-2018 Cape Bathurst: Seabird WQMx



Spot Messenger Surface Current Trackers Deployments in 2017 and 2019



2017 deployments



2019 deployments

